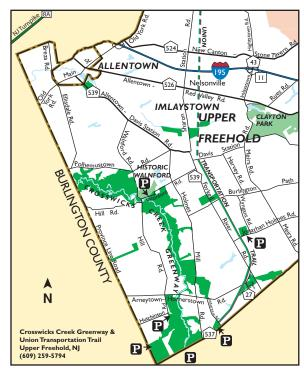
PARK HOURS

These Monmouth County parks are open every day of the year, free of charge.

Crosswicks Creek Greenway Hours: dawn-dusk Historic Walnford Hours: 8am – 4:30pm (grounds open later during summer) UTT Hours: dawn-dusk



Directions: From the East: GS Parkway to I-195: west to Exit 11 (Imlaystown/Cox's Corner). Turn left onto Rt. 43 (Imlaystown/Hightstown Rd.). At the first intersection turn right onto Rt. 526. At the first light, turn left onto Sharon Station Rd./Rt. 539 and follow for 2 miles, pass golf course, continue straight on Rt. 539 for another mile. Turn left onto Jonathan Holmes Rd. for UTT, or continue another few miles turning right onto Rt. 537 for both UTT & Crosswicks Creek parking.

Directions, From the West: Turnpike to I-195 east to Exit 8, Allentown, Rt. 524/539. Turn right and follow Rt. 539 through Allentown, turning left to separate from Rt. 524 in town. Stay on Rt. 539 and merge right, pass golf course, and follow directions above.

Monmouth County Board of Chosen Freeholders Board of Recreation Commissioners



Monmouth County Park System

Crosswicks Creek Greenway & Union Transportation Trail

Upper Freehold, NJ



www.monmouthcountyparks.com

Welcome to Crosswicks Creek Greenway

Located amidst horse farms, nurseries, and protected farmland in the rural, southwest portion of the county, more than 1,500 acres protect Crosswicks Creek, an important local water resource, and provide access for fishing, paddling and informal multi-use trails.

At the heart of this greenway is pastoral Historic Walnford, a former mill village that has been carefully preserved to highlight over 200 years of local history.


Crosswicks Creek & Environs

The creek begins near Fort Dix in Burlington County, travels 7 miles through Monmouth County, and ultimately empties into the Delaware River. Most of the greenway forms a narrow corridor of land around Crosswicks Creek (green & yellow areas on map). Plus more than 2,700 acres of surrounding farmland is preserved by the county and state Farmland Preservation Program (peach areas on map).

P Historic Walnford (GPS: Use 62 Walnford Rd.)

On the banks of Crosswicks Creek, this historic site has buildings to tour, exhibits to view, and beautiful grounds for quiet enjoyment—a great place to start exploring the area. Don't miss free gristmill

demonstrations weekends, April-November, 1-4pm.



Information About Lyme Disease

To avoid contact with the deer tick that may carry Lyme Disease, stay away from tall grass and shrubby areas, wear light-colored clothes, tuck long pants into socks, and check yourself for ticks during and after each visit to the park.

P Union Transportation Trail (UTT) (GPS: Use 7 Millstream Rd. or 121 Jonathan Holmes Rd.)

The first few miles of this natural surface, multiuse trail opened in 2010-11. A former railroad right-of-way, the UTT welcomes equestrians, walker/hikers and bicyclists. As new sections continue to open over time, users will eventually have access to all 9 miles of this trail, up through Assunpink Wildlife Management Area. Park off

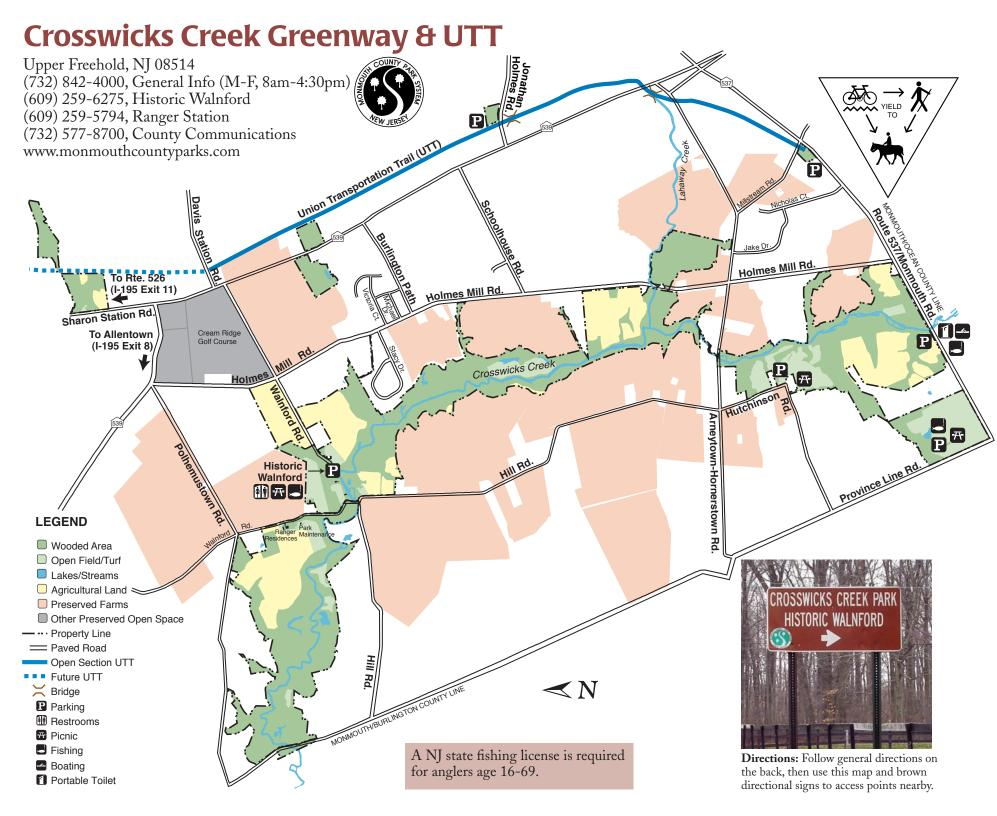
Rt. 537 on Millstream Rd. or Jonathan Holmes Rd.



PROTECT YOUR PARKS

The Park System preserves and manages natural and cultural resources on more than 15,000 acres of land in Monmouth County. Protecting water quality, eliminating invasive plant species, and promoting healthy wildlife habitats are just a few objectives. Please help protect the park by leaving flowers, plants, animals, and other features as you found them; adhering to posted park rules; using designated containers for trash, recyclables and pet waste; and keeping your pets leashed. Alcoholic beverages are not permitted.

An overabundance of white-tailed deer in and around this park is threatening the health of native plant and animal species. Portions of Crosswicks Creek Greenway may be open for bow hunting of deer during all or some of the State-regulated hunting season. All hunting areas are clearly posted. Call (732) 842-4000, ext. 4237 or visit www.monmouthcountyparks.com for more information.



P Hutchinson Rd. (GPS: Use 20 Hutchinson Rd.)

Informal trails (primarily mowed field edges) take visitors through the fields and along the forest's edge of this former horse training track.



Rt. 537/Monmouth Rd. (GPS Use 945 Monmouth Rd.)

This is an access point for paddlers, who will need to carry their canoe/kayak from the lot to the water. Crosswicks Creek has many portages (mostly fallen trees). Paddlers should be prepared to get out frequently and carry their boats. The scenery is lovely and most of the creek is surrounded by protected park property.



Province Line Rd.

(GPS Use 100 Province Line Rd.)
This site does not provide

This site does not provide access to Crosswicks Creek, it has its own "fishing hole"

and informal trails (primarily mowed field paths).

